

AIS RESOURCES

DEVELOPING SIX ADVANCED LITHIUM PROJECTS IN THE LITHIUM TRIANGLE, ARGENTINA

EXPLORING AND DEVELOPING FOUR ADVANCED GOLD PROJECTS IN THE WORLD'S BEST ADDRESSES FOR HIGH-GRADE GOLD MINES IN AUSTRALIA

Q1 - 2023



DISCLAIMER

Information set forth in this presentation contains forward-looking statements that are based on assumptions as of the date of this presentation. These statements reflect management's current estimates, beliefs, intentions and expectations. They are not guarantees of future performance. A.I.S Resources Ltd. ("AIS") cautions that all forward looking statements are inherently uncertain and that actual performance may be affected by a number of material factors, many of which are beyond AIS's control. Such factors include, among other things: risks and uncertainties relating to metal prices, changes in planned work resulting from weather, logical, technical or other factors, the possibility that results of work will not fulfill expectations and realize the perceived potential of AIS's mineral properties, uncertainties involved in the interpretation of drilling results and other tests, the possibility that required permits may not be obtained in a timely manner or at all, risk of accidents, equipment breakdowns or other unanticipated difficulties or interruptions, the possibility of cost overruns or unanticipated expenses in work programs, the risk of environmental contamination or damage resulting from the exploration operations, the need to comply with environmental and governmental regulations and the lack of availability of necessary capital, which may not be available to AIS on terms acceptable to it or at all. AIS is subject to the specific risks inherent in the mining business as well as general economic and business conditions. Accordingly, actual and future events, conditions and results may differ materially from the estimates, beliefs, intentions and expectations expressed or implied in the forward looking information. Except as required under applicable securities legislation, AIS undertakes no obligation to publicly update or revise forward-looking information. AIS does not intend, and does not assume any obligation, to update these forward-looking statements, except as required under applicable securities legislation. For more information on AIS, readers should refer to www.sedar.com for AIS's filings with the Canadian securities regulatory authorities and our website www.aisresources.com







Lithium Demand - Property Prices Soar with Lithium Price

Current sales of Lithium Projects in the area:


- Pozuelos Salar sold for \$925 million to Ganfeng by Petrol Plus
- Rincon was sold to Rio Tinto by Rincon Lithium for \$825 million



Drilling at Pocitos in 2018



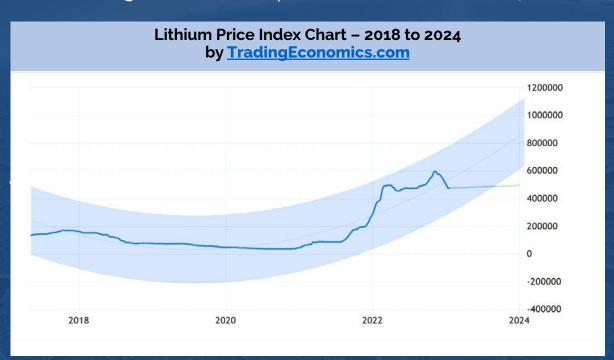
Brine flow at drill holes on Pocitos 1 & 2



Trenching and brine close to surface

Lithium Demand – Strong Price & Market Growth Forecast

"The global lithium market... is projected to grow to USD 6.62 billion in 2028 at a CAGR of 8.1% during the 2021-2028 period." *Quote from Fortune Magazine*



Trading Economics

January 2023 – Lithium is expected to trade at 482179.50 CNY/T by the end of this quarter, according to Trading Economics global macro models and analysts expectations. Looking forward, we estimate it to trade at 496504.50 in 12 months time.



Highlights – Six Advanced Drill-Ready Lithium Projects

The highly prospective ground staked in the Victorian Golden Triangle, the NSW Australia goldfields in Lachlan Fold Belt and Greenstone corridor – all around major fault systems and folding include these four drill-ready projects:



Incahuasi Project Candela II

Lithium Triangle, Northern Argentina

- AIS retains a 20% equity interest 3,000 Ha mineral claim.
- Spey Resources has a production drilling program planned for 1st quarter 2023.
- Spey can purchase AIS's 20% interest for US \$6 M.
- Includes additional payments if resource is larger than 45,000 Tonnes.



Pocitos 1 & 2 Projects, Pocitos Salar

Lithium Triangle, Northern Argentina

- AIS retains a 7.5% royalty for both properties.
- Pocitos 1 800 Ha Recharge Resources completed drilling a third well.
- Pocitos 2 532 Ha Spey Resources commenced drilling January 2023.
- \$1.5 M was spent exploring the properties in 2018.



Pocitos 7 & 9 Project, Pocitos Salar

Lithium Triangle, Northern Argentina

- AIS retains 20% until resource is declared, purchasable for a percentage of estimated value of the resource.
- C29 Metals listed ASX: C29) optioned these to evaluate lithium potential.
- 800 and 600 Ha for option fee of US\$430,000 for 9-month ending June 30, 2023.
- Option to acquire 80% for US\$2.38 M



Yareta XIII Project, Cauchari Salar

Lithium Triangle, Northern Argentina

- AIS is reviewing expressions of interest to option for Yareta for exploration and drilling.
- 1,525 hectares located at the southern end of the Cauchari Salar near Orocobre's properties (now Allkem ASX:AKE).

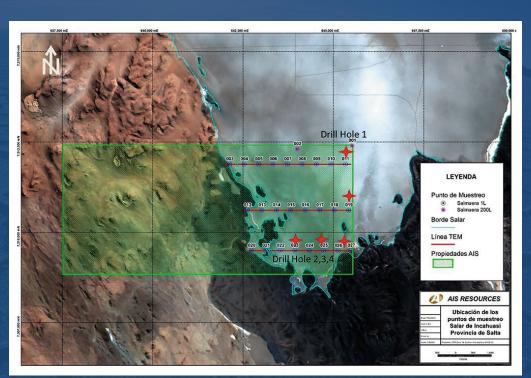


Incahuasi Project, Candela II – Overview

AIS retains a 20% equity interest 3,000 hectare mineral claim until a resource

is declared, at which point it can co-contribute to its development.

- Spey Resources has a production drilling program planned for 1st quarter 2023.
- Spey can purchase AIS
 Resources' 20% interest for
 US\$6 Million plus additional
 US\$250,000 for each
 additional 5 tonnes of
 lithium metal equivalent.



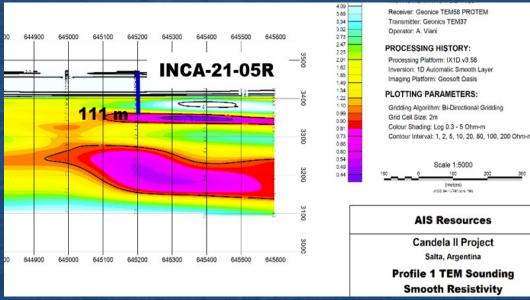


Incahuasi Project, Candela II - Drilling for Lithium

Joint Venture with Spey Resources

- Completed drilling on 3 x 50m holes 1 x 70m and 1 x 250m
- Aquifers were intercepted with lithium values of 153 ppm pink area below

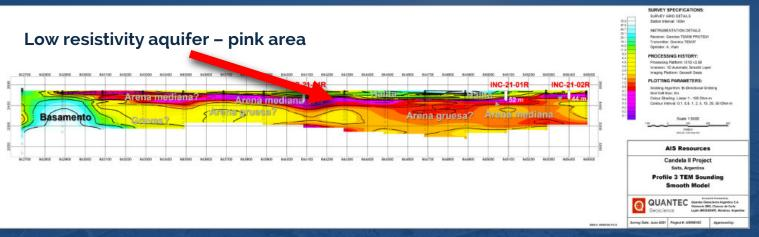




Brines coming to surface

Geophysics show low resistivity areas (pink) where aquifers were intercepted.

Incahuasi Project, Candela II – Geophysics & Aquifers











Incahuasi Project, Candela II – Drilling at Drill Hole 1 Site



99.5% Lithium Carbonate produced from surface brine samples using Ekosolve[©] Process to be employed by AIS Resources/








Pocitos 1 & 2 Project, Pocitos Salar – Overview

- AIS retains a 7.5% royalty on lithium carbonate sales for both properties.
- Pocitos 1 800 hectares Recharge Resources commenced drilling a third well.
- Pocitos 2 532 hectares Spey
 Resources commenced drilling
 October 2022.
- Optioned for US\$1 M and US \$732 K
 payable by June 30,2023 respectively.
- AIS spent USD\$1.5m completing extensive sampling, TEM geophysics, and 830m of diamond drilling, core assays for transmissitivity and porosity.





Pocitos 1 & 2 Project, Pocitos Salar – Drilling Success

2018 video of brine flow from HQ 2018 drill holes on Pocitos 1 and 2, 7km north



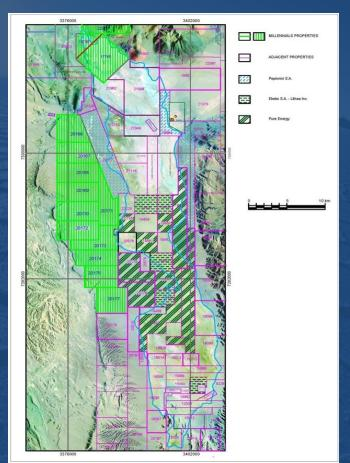






Pocitos 7 & 9 Project, Pocitos Salar - Overview

- C29 Metals Limited (listed ASX: C29) optioned these to evaluate lithium potential.
- AIS retains 20% purchasable for a percentage of the estimated value of the resource property.
- 800 and 600 hectares for US\$430,000 for 9month ending June 30, 2023.
- Option to acquire 80% for a total of US\$2.38 M
 by June 30, 2023
- Geophysics and deep trench sampling showed low resistivity indicating sandy units containing brine may be present.







Pocitos 7 & 9 Project, Pocitos Salar – Key Features

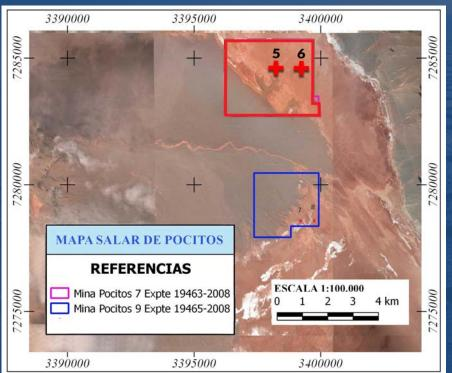
- Substantially explored by AIS, Chengxiu, Millennial extensive sampling and geophysics completed – projects cover 800 Has and 600 Has on the salar
- Detailed 5m depth trenching of 10 trenches
- VTEM geophysics shows low (<0.020hm-m) aquifers with K,Mg,Li brines (not saltwater which is >0.026)
- 25km from Pocitos Town, gas line is within 500m of concession boundary
- Easily accessible by road and a highway through Pocitos – excellent infrastructure
- Friendly pro lithium mining indigenous communities close by at Pocitos
- Drilling commenced January 2023





Pocitos 7 & 9 Project, Pocitos Salar – Drill Hole Location Map

+ Mark for suggested drill hole locations from the geophysics

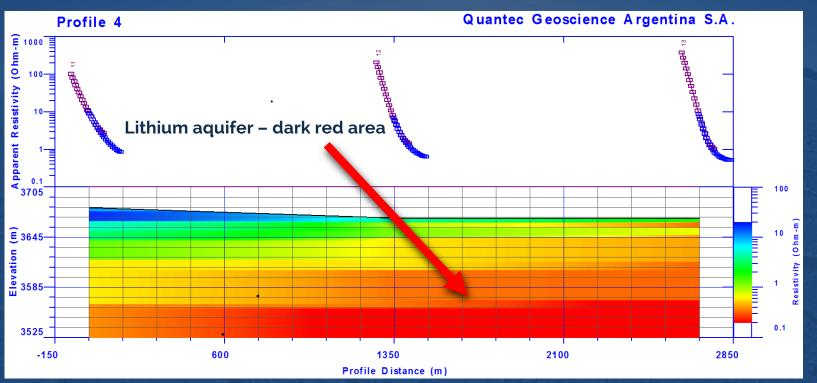






Pocitos 7 & 9 Project, Pocitos Salar – Geophysics

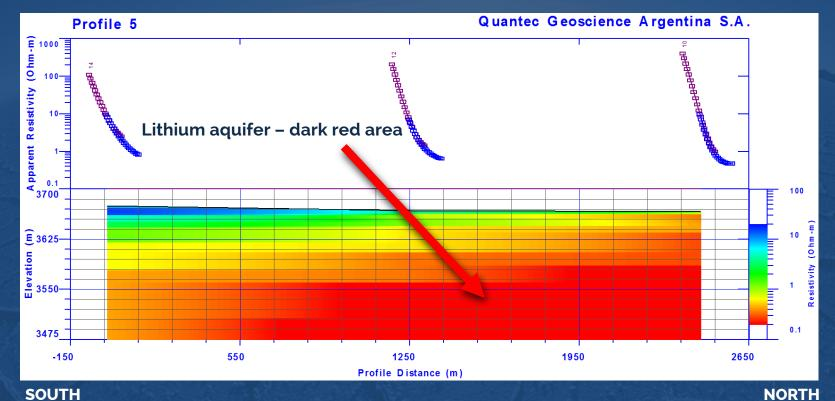
Red area denotes the aquifer inferred from resistivity 130m from surface – east west



EAST WEST

Pocitos 7 & 9 Project, Pocitos Salar – Geophysics

Black line denotes the aquifer inferred from resistivity 130m from surface – north south



17

Yareta XIII, Cauchari Salar - Overview

- AIS is reviewing expressions of interest to option for Yareta for exploration and drilling.
- Close to famous lithium salars such as Cauchari, Olaroz, Rincon, Pozuelos, Pocitos
- 1,525 hectares located at the southern end of the Cauchari Salar near Orocobre's properties (now Allkem ASX:AKE).
- Results of a 2010 Gravity /
 TEM survey conducted by
 Orocobre indicate if there is
 brine it will be at depth in the
 southern end.





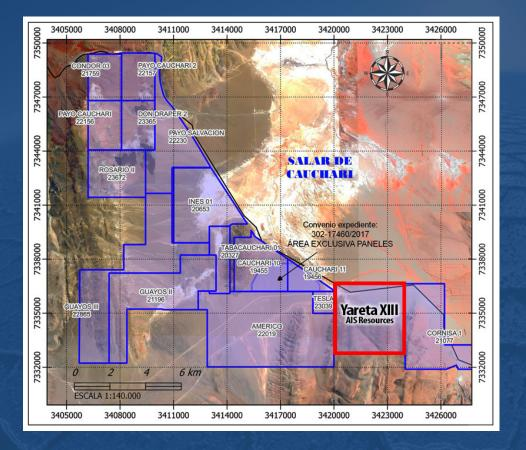
Yareta XIII, Cauchari Salar – Key Features

- Substantially explored by Orocobre sampling drilling and geophysics nearby –
 Jujuy Province covers 1,525 Has area land as well as salar
- VTEM geophysics shows low (<0.020hm-m) aquifers with K,Mg,Li brines (not saltwater which is >0.026) nearby by Orocobre in 2010
- Drill hole data suggests the lithium brines are at depth and concentrated
- 50km from San Antonio de la Cobre (2,000 people)
- Easily accessible by road highway goes through Northern section
- Friendly pro lithium indigenous communities close by at Olocapto





Yareta XIII, Cauchari Salar - Prime Location



- Currently the Cauchari-Olaroz basin has several mining projects in different phases, from initial exploration to production phases.
- Some of the operating companies include these public companies listed on S&P/TSX and NYSE:
 - Lithium Americas Corp. LAC
 - Ganfeng Lithium Co. Ltd.
 - Minera Exar S.A.







Highlights – Four Advanced Drill-Ready Gold Projects

The highly prospective ground staked in the Victorian Golden Triangle, the NSW Australia goldfields in Lachlan Fold Belt and Greenstone corridor – all around major fault systems and folding include four drill-ready projects:



Kingston Gold Project

Victorian Golden Triangle, Stawell, Victoria – 100% Owned

- Exploration Licence EL6318

 167 sq km property
 located 35km north-west
 from Stawell, Victoria.
- The best recent drill results were 3.6m at 16.89 g/t Au, including 2.5m at 24.27 g/t Au



Fosterville-Toolleen Gold Project

Victorian Golden Triangle, Bendigo, Victoria – 100% Owned

- Exploration Licence EL6001 –
 28 sq km
- Closest to Fosterville Gold Mine (<u>TSE: AEM</u>) – 9 Moz
 7.3 g/t Au in an open pit mine.
- Soil sampling, geophysics completed and preparing drill program 2



Yalgogrin Gold Project

New South Wales - 40% Owned

- Exploration Licences ELA6030

 56 sq km & EL5891 2.8 sq
 km property
- Ideal for heap leach recovery for high grade and low grade mineralization. 80m at 1.5gm/t.
- Significant gold discovered from drilling 20 metres below surface – results up to 32.1 g/t Au.



Bright Gold Project

Victorian Golden Triangle, Victoria – 60% Owned

- EL006194 contains more than 250 historical gold mines, reefs (quartz veins) and gold occurrences dating back to the 1890's.
- Historically the EL006194 yielded 341,000 oz gold at grades ranging between 7-99 g/t, averaging 22 g/t Au.

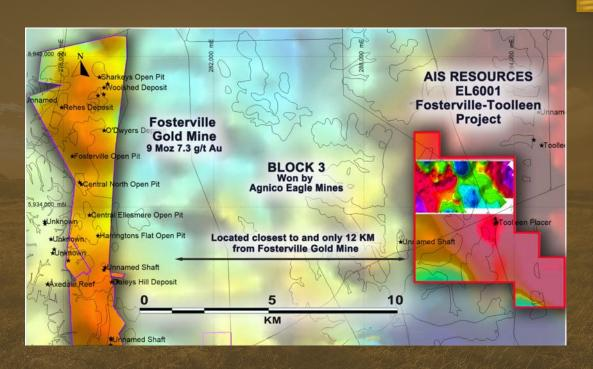






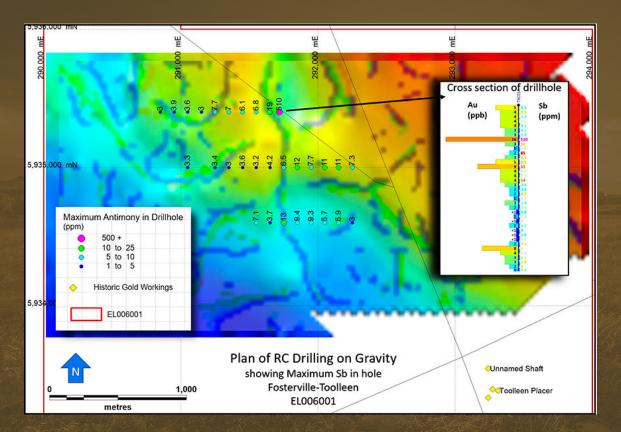
Fosterville-Toolleen – Gold Project

- Exploration Licence EL6001
 Closest to Fosterville Gold Mine
 open pit mine with 9 Moz 7.3 g/t Au
- Drill-ready project with IP geophysics and R-C/diamond drilling to complement drill & radar geophysics work done to date
- Fosterville initial drill results reported for the Lower Phoenix VG intercept was 51.7 g/t Au over 2.6 m (ETW 2.2 m), including 215 g/t over 0.6 m (ETW 0.5 m) in hole UDH4051. AISC per ounce sold of \$785 versus \$804 in YTD 2020
- Open-pit M&I Mineral Resources tripled to 14,718,000 oz (572.0M tonnes @ 0.80 g/t);





Fosterville-Toolleen Gold Project - Phase 1 RC Drilling on Gravity - Sb Discovery



In August, AIS announced the discovery of elevated antimony levels in the eastern portion of the Company's Fosterville-Toolleen Gold Project.

AIS Resources Consultant Phil Thomas commented: "Finding another nothings

"Finding another pathfinder in Sb at Toolleen Fosterville Gold Project is important. It is well known that antimony is a key pathfinder for gold as is evident at the neighbouring Kirkland Lake Fosterville Gold Mine and more importantly the Mandalay Resources Costerfield Gold Mine."

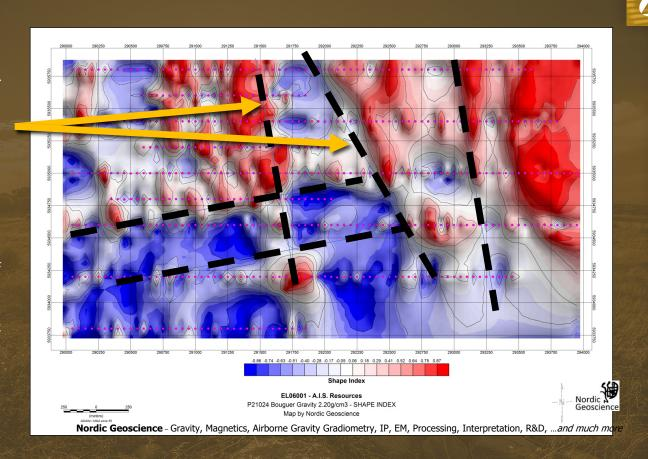


Fosterville-Toolleen Gold Project – Structures Well Defined

The Shape Index image also focusses on short-wave length (near surface) features.

The edges of the NNW-SSE striking structures are well imaged. The Shape Index is used for structural interpretation.

The image shows the gravity highs and lows of different structures that are denser connotating different types of sediments aligned along shear and fault structures. Usually where these intersect the gravity changes due to the mineralised fluids that may contain gold and arsenopyrites the main pathfinder



Fosterville-Toolleen Gold Project – P21024 Bouguer Gravity – Target Selection

R1 and R2 are both cut by what may be a steeply dipping normal fault "N1"

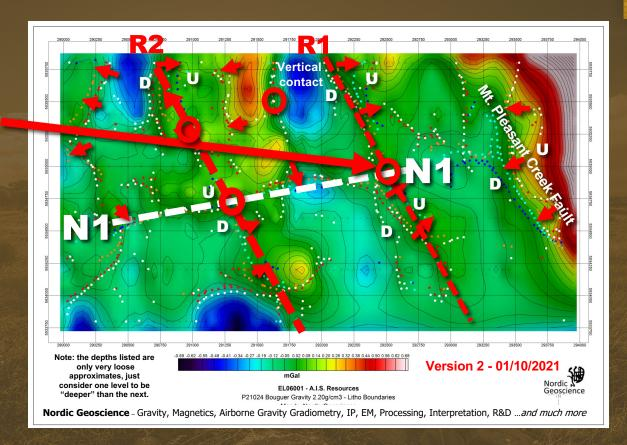
The intersection of R1 and N1 presents a high priority drill target.

Soil sampling in the area between R1 and R2 with sufficient extension is encouraged.

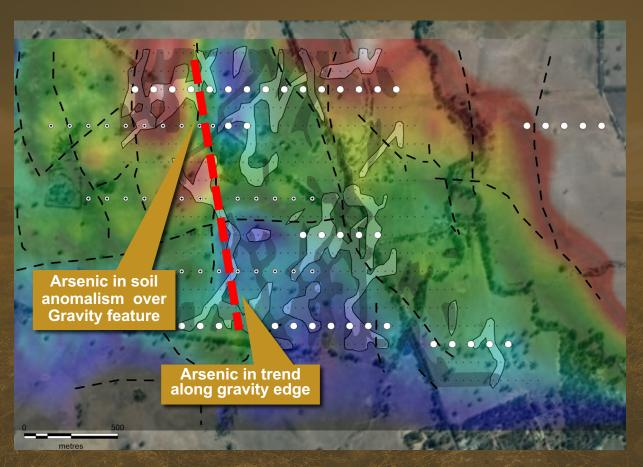
The gravity coverage in the eastern and southern parts of the survey will be infilled to 200m line spacing in a followup gravity survey

> Litho-Boundaries: Colour Approx. Depth

White ~ 25m
Red ~ 50m
Orange ~ 100m
Oyan ~ 150m
Dark Blue ~ 200m



Fosterville-Toolleen Gold Project – Drill Hole Locations

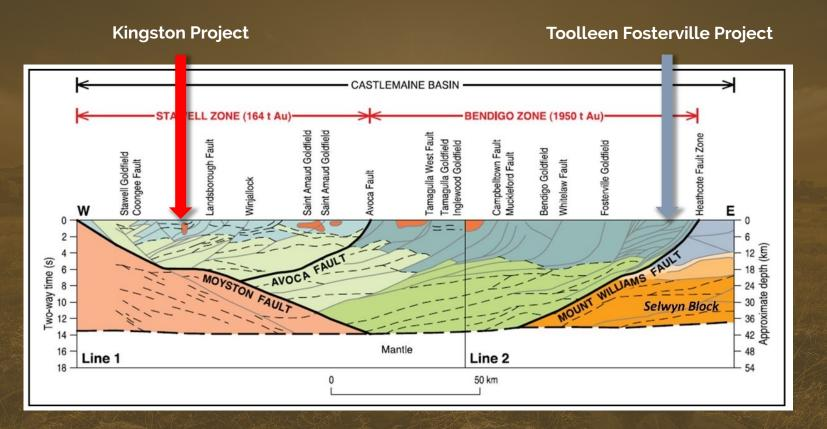


Map Description

- White solid dots represent drill targets
- White dots with black centre is first drilling phase locations
- RC drill program is being scheduled for December/ subject to rig availability/ conditions and landowner permission
- Map shows the Arsenic in soil contours over an upper continued gravity image with key positions identified. A selection of samples will be submitted for ultrafine analysis via Ultratrace laboratories to measure low level concentrations of elements including gold and antimony which will be incorporated into further drill targeting.

Fosterville-Toolleen Gold Project – Geology Encountered

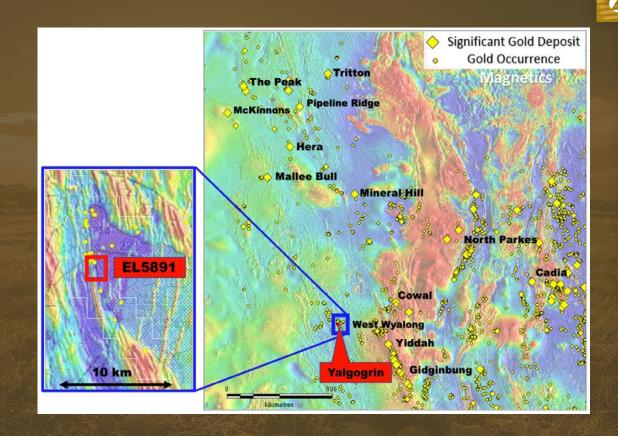






Yalgogrin Gold Project – Great Location, Close to Biggest Australian Producers

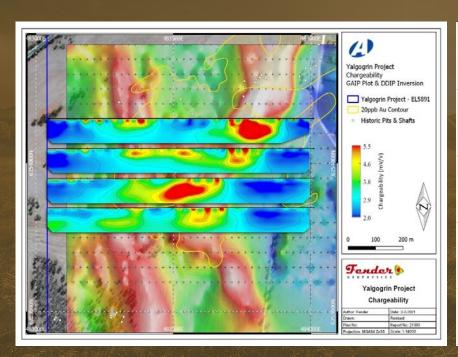
- Located in the World Class Gold District Lachlan Fold belt of NSW.
- Home to world class gold deposits including Cadia, North Parkes and Lake Cowal.
- The gold mineralization is believed to be Orogenic style.
- EL5891 covers southern portion of Yalgogrin Goldfield.
- Gold mined historically within the granite and meta-sediments close to contact.

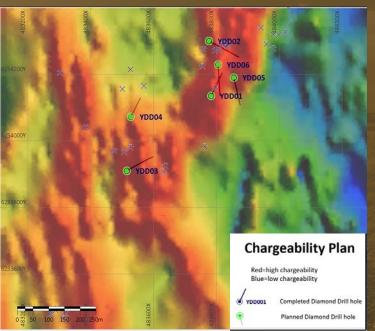


Yalgogrin Gold Project - NSW Geophysics

YDD01 intercepted 87m of gold at 1.5gm/t

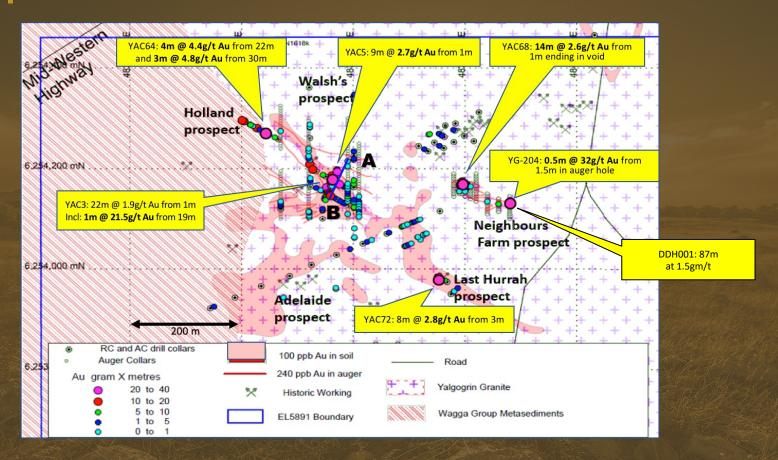
The IP survey highlighted a significant number of highs in red with deep intersections down to 200m





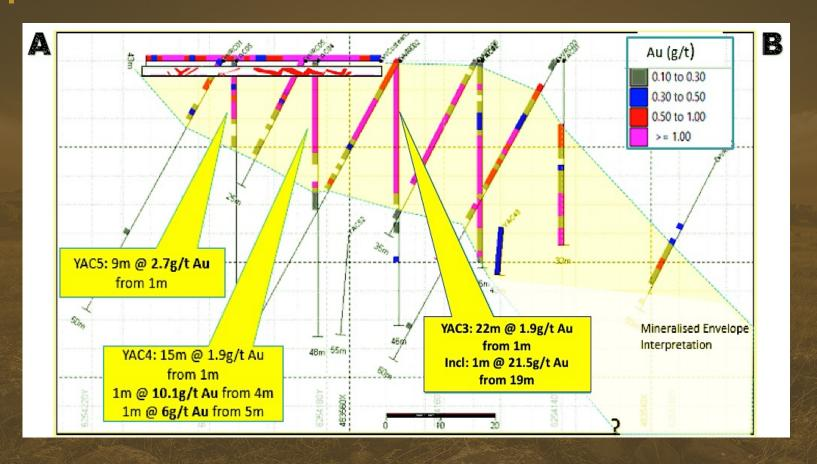


Yalgogrin Gold Project – EL5891 Best Intercepts on Plan





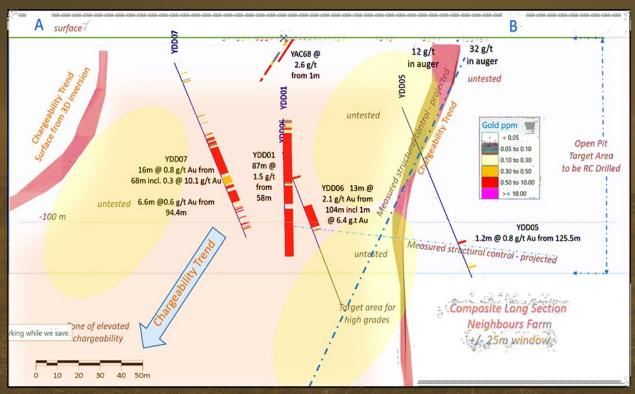
Yalgogrin Gold Project – Walsh's Prospect Section







Yalgogrin Gold Project – Next Drill Phase – Open Pit



YDD02 through to YDD07 were following up on 87m @ 1.5 g/t Au in YDD01.
YDD01 appeared to be drilled down dip of the mineralization, and this was confirmed in subsequent drilling.

The Best Assay Results

Were returned from the Neighbours Farm drill holes which included 1m @ 6.4 g/t Au in YDD06 and 0.3m @ 10 g/t Au in YDD07.

Assay Results

YDD06 and YDD07 were both within a broader thickness of mineralization grading between 0.6 and 2.1 g/t Au on average. True width of the gold mineralized envelope >0.3 g/t Au is variable up to 40m dipping steeply to the north-west and displays pinch and swell tendencies in the three holes so far intercepting gold.










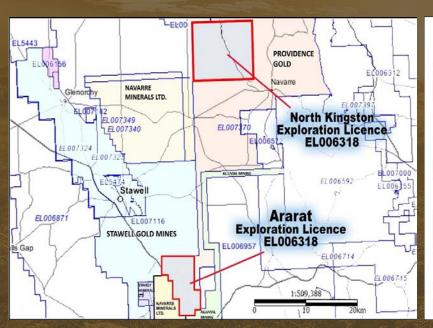
FIG 12: SAMPLE YDD1, 111,68-111.75m (Reflected plane polarised light, Obj. x50. Image PS124125). Within the sulfide-rich band at the margin of the vein, native gold grains (bright pale yellow, centre) lie in close association with pyrite (cream), arsenopyrite (white), sphalerite (dull medium grey_ and galena (pale bluish grey).

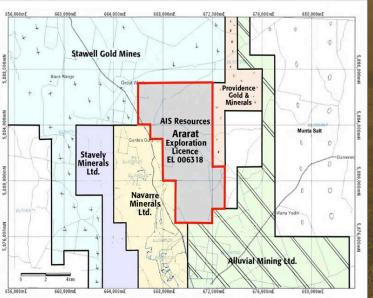


Kingston Gold Project – Exploration Licence EL6318

The Exploration Licence EL6318 has two properties:

- North Kingston Mine and Ararat sections surrounded by multiple mining public & private companies.
- Ararat's western border is flanked by the Navarre Minerals (<u>ASX: NML</u>) and the Stavely Minerals (<u>ASX: SVY</u>) discoveries.

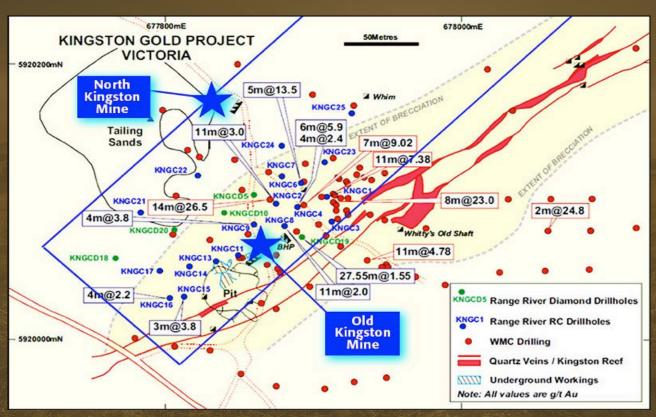






Kingston Gold Project - Kingston Mine Royalty 15%

AIS has a 15% royalty for gold taken from the Kingston Mine on the company's EL.





Kingston Gold Project – Overview

Historically Prolific Gold Production Area

- 1900 to 1903 The Old Kingston Mine production as estimated by the then Mining Surveyor was 2,762ozs of gold from mining 11,764 tonnes of ore at 7.3 g/t Au average grade.
- 1931 to 1932 Previous exploration at North Kingston EL was undertaken by BHP/WMC under joint ventures with Southern Continental, Hume Mining and Platsearch. BHP commenced exploration at the North Kingston EL by sinking a shallow prospecting shaft 25 metres northeast of the Old Kingston Mine shaft.
- 1986 to 1989 Western Mining Corporation (WMC) recognised the potential for high-grade outcropping areas, making this magnetic trend a favourable corridor for hosting gold deposits.
 Previous drilling by Hume Mining and WMC has intersected 1m at 15.4 g/t and 2m at 24.8 g/t Au outside the Kingston Mine area.
- 1980s WMC Limited drilled 213 holes totalling 10,312m around the old Kingston Mine. This resulted in significant gold drill results 8m @ 23.0 g/t Au from 28m in KINC6 9m @ 40.5 g/t Au from 78m in KINC58.







Kingston Gold Project - Overview - continued

Historically Prolific Gold from 2002 On

• 2002-2010 – Range River Gold Limited undertook a program of geological mapping, rock chip sampling and drilling. The best drilling results were 5m @ 12.6 g/t Au from 63m in hole KNGC6; 6m @ 5.8 g/t Au from 52m in hole KNGC4; and 5m @ 4.3 g/t Au from 77m in hole KNGC2.

 2012 – Navarre Minerals Limited which held the concession at the time announced drill results of 16.9m at 5.5 g/t Au from a depth of 65.7m down-hole, including 3.1m at 29.5 g/t Au. Visible gold was identified between 65.7m and 65.9m down-hole within a quartz breccia on the hanging wall side of a quartz lode structure.

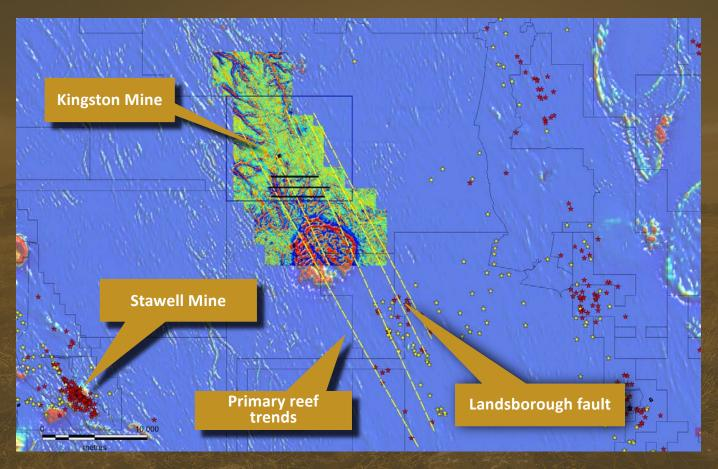
 2019 March – Starwest Drilling drilled four holes for the current owners near the Old Kingston Mine site. Holes SWK001 to 4 to a depth of 70 to 80m with results up to 24.27 g/t Au.

 2020 March – Navarre – The Resolution Lode drilling detected gold extending over 300m in depth which may continue further near the Coongee fault, in the Irvine Gold Prospect (on our Western border).





Kingston Gold Project – Magnetic Study Showing Trends and Drill Targets







Bright Gold Project - Overview

Another Historically Prolific Gold Production Area

- Bright Gold Project EL006194 contains more than 250 historical gold mines, reefs (quartz veins) and gold occurrences dating back to the 1890's.
- Historically the EL006194 yielded 341,000 oz gold at grades between 7-99 g/t, averaging 22 g/t Au.
- The largest producers on the Project were the Rose, Thistle and Shamrock mine @ 22.2g/t Au for 140,000 oz and the Oriental Mine @ 28g/t for 6,194 oz.
- The Bright Gold Project a premium location and only 6 km from E79's Happy Valley Project.
- The Project and surrounds is comprised of many major historical workings and recorded production of over 730,000 oz from both alluvial and rock mining.
- In December 2021 AIS acquired 60% of the Bright Gold Project from Clarus Resources Pty Ltd with the option to acquire 100%.

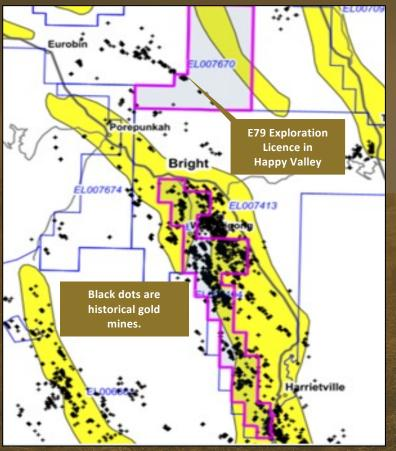
Williams Reef Mine rockchips of gold located only 600m metres from where drilling has commenced.

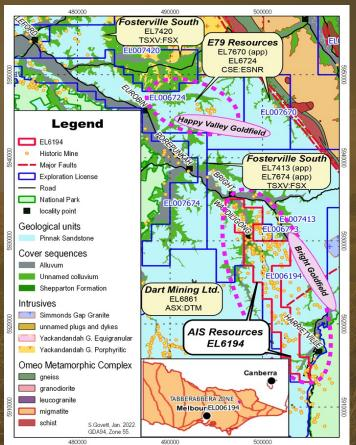






Bright Gold Project - Premium Location, Close Proximity to E79

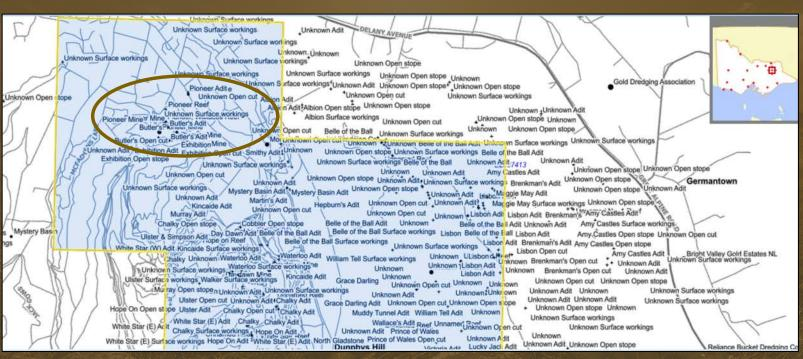






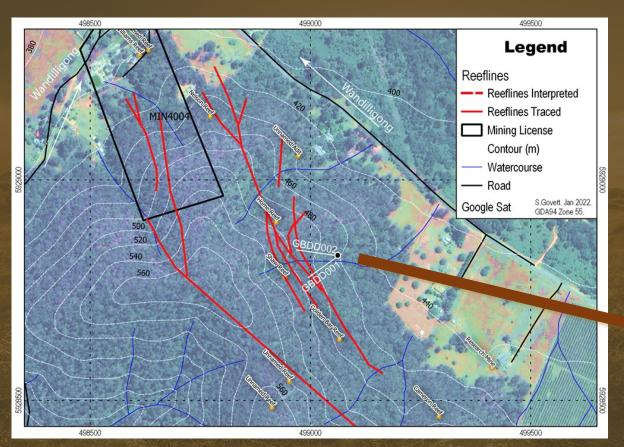
Bright Gold Project - 250 Historical Mines, Reefs & Workings

The northern section of the Exploration Licence shows the large number of historic mines, reefs and workings that are walk-up targets for drilling. The Pioneer Mine (shown in the gold ellipse) was the most successful mine in the northern area and will be drilled shortly by AIS Resources. Adjacent to the Pioneer mine is a cleared pine plantation area. The town of Bright is to the north.





Bright Gold Project – Golden Bar Reef Drill Holes – GBDD001-002



Drill holes GBDD001 and GBDD002 were drilled to test the down plunge intersections of Shaws-Home Reef and Red Leader-Home Reef. Logging and assaying of these holes are to be finalized in the first quarter of 2022.

MIN4004 is in our exploration licence but owned by another miner.



Bright Gold Project – Core Sections Showing Sulphide Mineralization





Stewart Govett and Geologist Denis Walsh inspecting some of the 223 metres of DDH core from two drill holes showing massive sulphides that may contain gold and a large quartz vein intersected with pyrites and arseno-pyrites.

AIS Resources Geologist Stewart Govett has determined that 223 metres of DDH core from two drill holes produced in the most drilling show massive sulphides that may contain gold and a large quartz vein intersected with pyrites and arseno-pyrites.

Comparison of the structural relationships between five gold deposits in Ordovician rocks of the central Victorian slate belt reveals a similar history and structural control of gold mineralization.

Large quartz veins, spatially associated with gold mineralization, such as the famous saddle reefs of Bendigo, formed during the second deformation, earlier than the gold mineralization itself.

Access of fluids resulting from metamorphism and deformation to the brecciated, fractured and jostled blocks of country rock created conditions suitable for the precipitation of gold through a sequence of alteration, replacement and infill.

The dominant structural relationships that resulted in the generation of these sites were (A), the high angle of the axial plane of the fourth deformation to earlier structures and (B), the presence, during mineralization of large, pre-existing quartz veins that acted as structural discontinuities on which brecciation could occur. These factors allow a predictive capacity for exploration in the region.







Experienced Management Team





Martyn Element President, CEO & Chairman

Primarily focused on sourcing capital globally and advising companies worldwide, with a proven track record of success. Has raised over \$500 million for the public and private companies. Was responsible for successfully advising 17 and listing 12 Australian public companies in Canada. Previously was a stock broker and subsequently a director of corporate finance in Canada



Kiki Smith, B.A.(Econ), CPA, CGA Chief Financial Officer

Brings more than two decades of experience in managing junior listed companies in the mining exploration debt and equity financings, corporate structure sector. Has led a number of companies design, cash flow management and forecasting, legal and regulatory compliance, investor communications, stakeholder engagement and risk management.



Anthony Balme FCA Independent Director

An active participant in a number of public and private ventures with a focus on early stage opportunities in the resource sector. He is the Chairman of Carter Capital Ltd., Lymington Underwriting (insurance) and Alton Resource Corporation. In the public sector, he is Chairman of Forum Energy Metals listed on the TSX and formerly of Ortac Resources (AIM).

51

Experienced Management Team



Phillip Thomas, BSc Geol, MBusM FAusIMM MAIG MAIMVA (CMV) Geological Consultant

A specialist in gold, lithium and iron ore exploration and mining projects in Mexico, US, Chile, Argentina and Australia. He has deep experience in geological exploration in the gold, copper, lithium brines and iron ore sectors. He is a member of the Australian Institute of Geoscientists, of the Australasian Institute of Mining and Metallurgy and a certified Mineral Valuer



Stewart Govett, BSc. Geology, MAIG, Geological Advisor / Consultant

Stewart has over 15 year experience as a specialist in gold mining and exploration in in central Victorian orogenic gold systems. He has been able to generate many prospects based on self-directed research into historical data and current exploration programs, combined with structural modelling and geochemical analysis being tested with current drilling. Stewart is Principal Geologist for ExAct Geosciences and holds a 40% interest indirectly in EL006194.



Dr. Rod Boucher, BSc Geol, PhD Geol, Advisory Board Member

Rod is the Toolleen vendor and a world-class Victorian goldfields geologist living in Bendigo. Since 1997 he has been working on turbidite-hosted gold deposits at Fosterville, Bendigo, Ballarat and numerous smaller deposits. He's a specialist in grass-roots exploration, including mapping, geophysics, geochemistry, and drilling.





Share Structure & Exchange Listings

As of January 23, 2023

Shares 204,215,409

Options 16,221,667

Warrants <u>106,785,388</u>

Fully Diluted 327,222,464

Exchange Listings

TSX.V: AIS

OTCQB: AISSF

Frankfurt: 5YHA



Corporate Contact



A.I.S. Resources Limited

Suite 1120 789 West Pender Street Vancouver, BC V6C 1H2 Canada

T +1-604-687-6820

Listed on:

TSX.V: AIS | OTCQB: AISSF

www.aisresources.com

For more information, please contact:

Martyn Element Chairman of the Board, Director M +1-604-220-6266 melement@aisresources.com

Kiki Smith
Chief Financial Officer
M: +1-778-968-1176
ksmith@aisresources.com