

**Disclaimer** 

TSX-V: AIS OTCQB: AISSF

Information set forth in this presentation contains forward-looking statements that are based on assumptions as of the date of this presentation. These statements reflect management's current estimates, beliefs, intentions and expectations. They are not guarantees of future performance. A.I.S Resources Ltd. ("AIS") cautions that all forward looking statements are inherently uncertain and that actual performance may be affected by a number of material factors, many of which are beyond AIS's control. Such factors include, among other things: risks and uncertainties relating to metal prices, changes in planned work resulting from weather, logical, technical or other factors, the possibility that results of work will not fulfill expectations and realize the perceived potential of AIS's mineral properties, uncertainties involved in the interpretation of drilling results and other tests, the possibility that required permits may not be obtained in a timely manner or at all, risk of accidents, equipment breakdowns or other unanticipated difficulties or interruptions, the possibility of cost overruns or unanticipated expenses in work programs, the risk of environmental contamination or damage resulting from the exploration operations, the need to comply with environmental and governmental regulations and the lack of availability of necessary capital, which may not be available to AIS on terms acceptable to it or at all. AIS is subject to the specific risks inherent in the mining business as well as general economic and business conditions. Accordingly, actual and future events, conditions and results may differ materially from the estimates, beliefs, intentions and expectations expressed or implied in the forward looking information. Except as required under applicable securities legislation, AIS undertakes no obligation to publicly update or revise forward-looking information. AIS does not intend, and does not assume any obligation, to update these forwardlooking statements, except as required under applicable securities legislation. For more information on AIS, readers should refer to www.sedar.com for AIS's filings with the Canadian securities regulatory authorities and our website www.aisresources.com



TSX-V: AIS
OTCQB: AISSF

The highly prospective ground staked in the Victorian Golden Triangle, the NSW Australia goldfields in Lachlan Fold Belt and Greenstone corridor – all around major fault systems and folding include these four drill-ready projects:



# Kingston Gold Project

Victorian Golden Triangle, Stawell, Victoria

- Exploration Licence EL6318 167 sq km property located 35km north-west from Stawell, Victoria.
- The best recent drill results were 3.6m at 16.89 g/t Au, including 2.5m at 24.27 g/t Au.



#### Fosterville-Toolleen Gold Project

Victorian Golden Triangle, Bendigo, Victoria

- Exploration Licence EL6001 28 sq km
- Closest to Fosterville Gold Mine (NYSE: KL) – 9 Moz
   7.3 g/t Au in an open pit mine.
- Soil sampling, geophysics completed and preparing drill program 2



#### Yalgogrin Gold Project

**New South Wales** 

- Exploration Licences ELA6030

   56 sq km & EL5891 2.8 sq
   km property
- Ideal for heap leach recovery for high grade and low grade mineralization. 80m at 1.5gm/t.
- Significant gold discovered from drilling 20 metres below surface – results up to 32.1 g/t Au.



# Bright Gold Project

Victorian Golden Triangle, Victoria

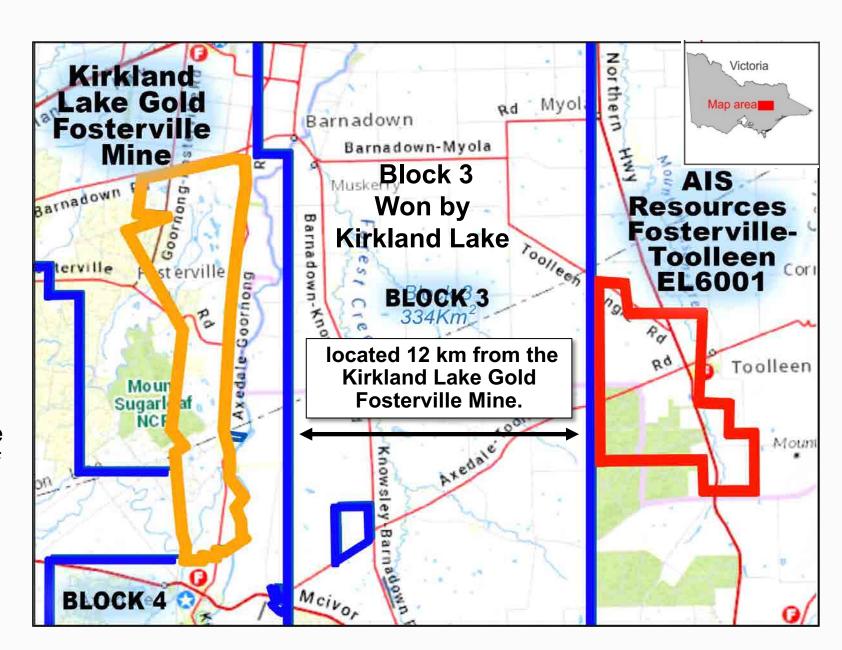
- EL006194 contains more than 250 historical gold mines, reefs (quartz veins) and gold occurrences dating back to the 1890's.
- Historically the EL006194 yielded 341,000 oz gold at grades ranging between 7-99 g/t, averaging 22 g/t Au.





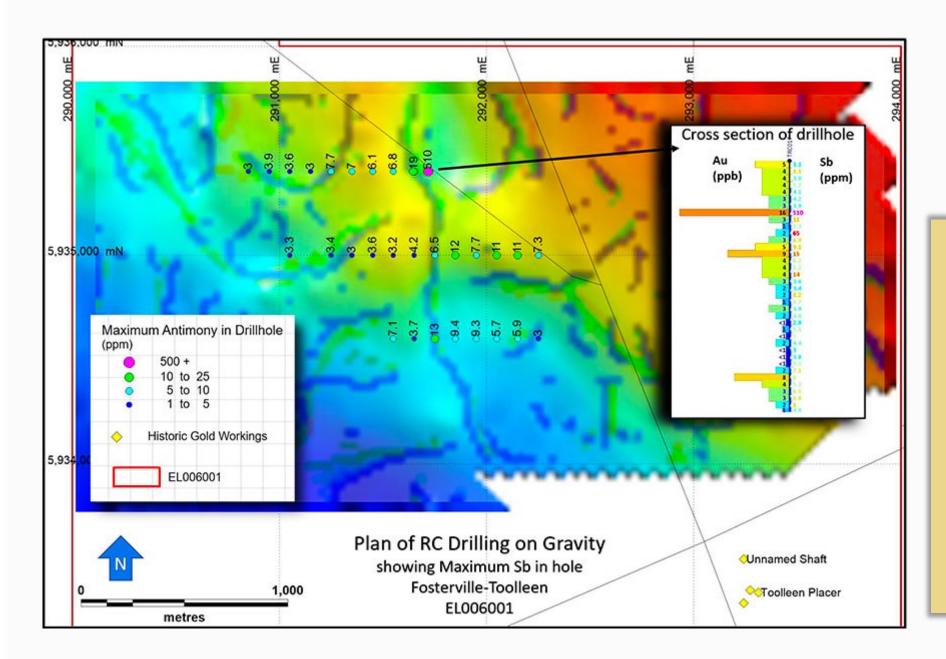
### Fosterville-Toolleen – Gold Project

- Exploration Licence EL6001 –
  closest to Fosterville Gold Mine
  (NYSE: KL) 9 Moz 7.3 g/t Au in
  the open pit mine.
- Drill-ready project with IP geophysics and R-C/diamond drilling to complement drill & radar geophysics work done to date
- Kirkland drill result initially reported for the Lower Phoenix VG intercept was 51.7 g/t Au over 2.6 m (ETW 2.2 m), including 215 g/t over 0.6 m (ETW 0.5 m) in hole UDH4051. AISC per ounce sold of \$785 versus \$804 in YTD 2020
- Open-pit M&I Mineral Resources tripled to 14,718,000 oz (572.0M tonnes @ 0.80 g/t);





### Fosterville-Toolleen – Phase 1 RC Drilling on Gravity – Sb Discovery



In August, AIS announced the discovery of elevated antimony levels in the eastern portion of the Company's Fosterville-Toolleen Gold Project.

# AIS Resources CEO Phil Thomas commented

"Finding another pathfinder in Sb at Toolleen Fosterville Gold Project is important. It is well known that antimony is a key pathfinder for gold as is evident at the neighbouring Kirkland Lake Fosterville Gold Mine and more importantly the Mandalay Resources Costerfield Gold Mine.

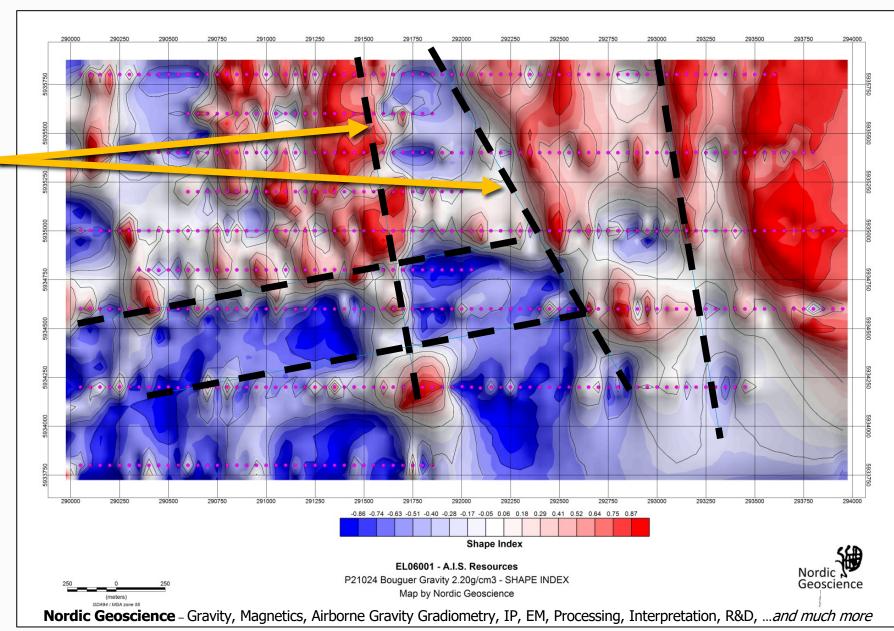


TSX-V: AIS OTCQB: AISSF

The Shape Index image also focusses on short-wave length (near surface) features.

The edges of the NNW-SSE striking structures are well imaged. The Shape Index is used for structural interpretation.

The image shows the gravity highs and lows of different structures that are denser connotating different types of sediments aligned along shear and fault structures. Usually where these intersect the gravity changes due to the mineralised fluids that may contain gold and arsenopyrites the main pathfinder



### Fosterville-Toolleen – P21024 Bouguer Gravity – Target Selection

R1 and R2 are both cut by what may be a steeply dipping normal fault "N1".

The intersection of R1 and N1 presents a high priority drill target.

Soil sampling in the area between R1 and R2 with sufficient extension is encouraged.

The gravity coverage in the eastern and southern parts of the survey will be infilled to 200m line spacing in a follow-u gravity survey

# Litho-Boundaries: Colour Approx. Depth

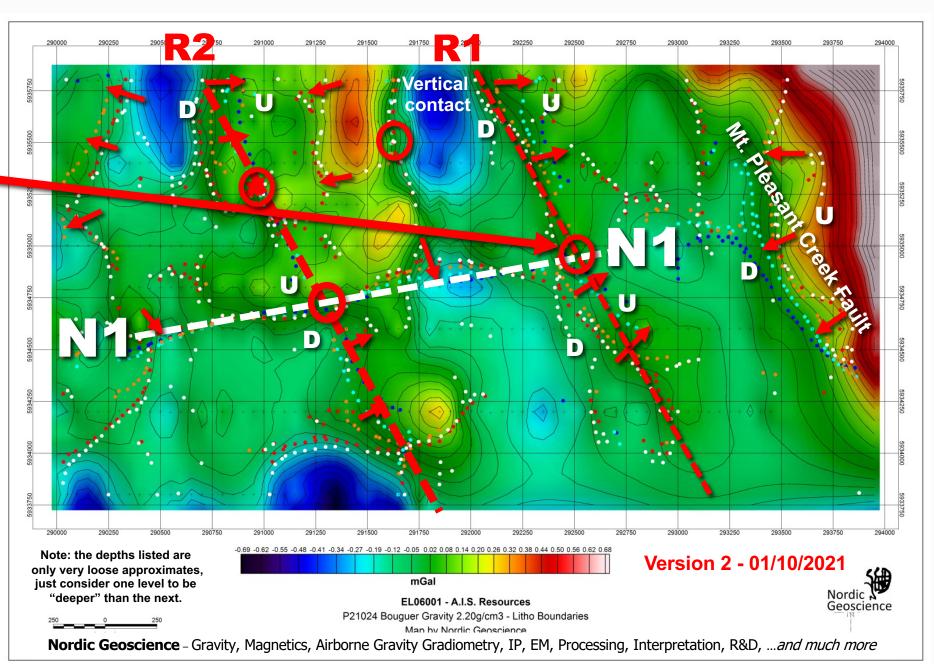
White ~ 25m

**Red ~ 50m** 

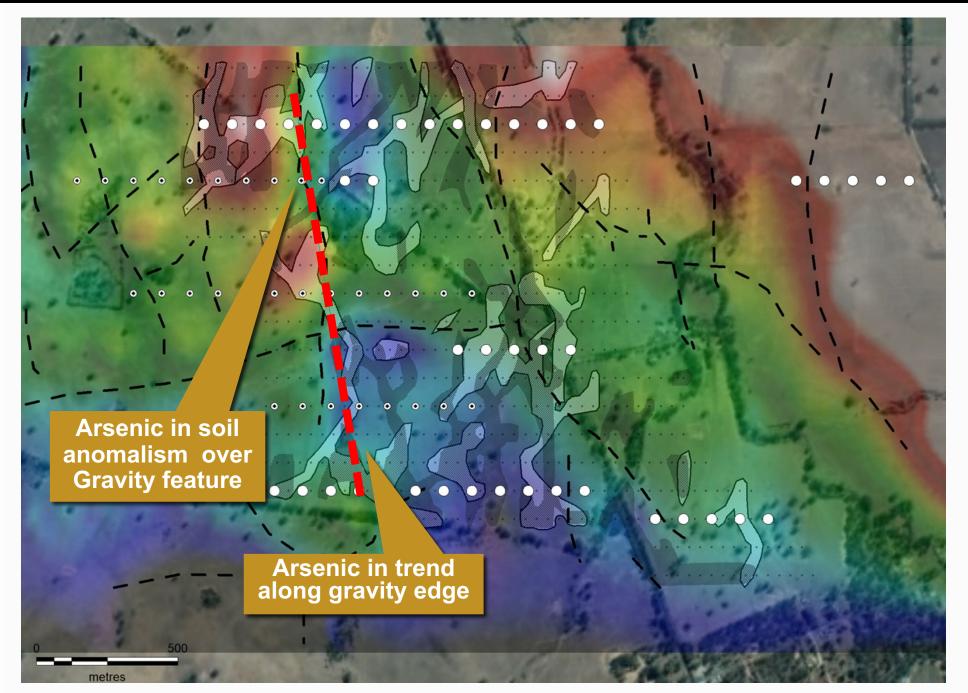
Orange ~ 100m

Cyan ~ 150m

Dark Blue ~ 200m





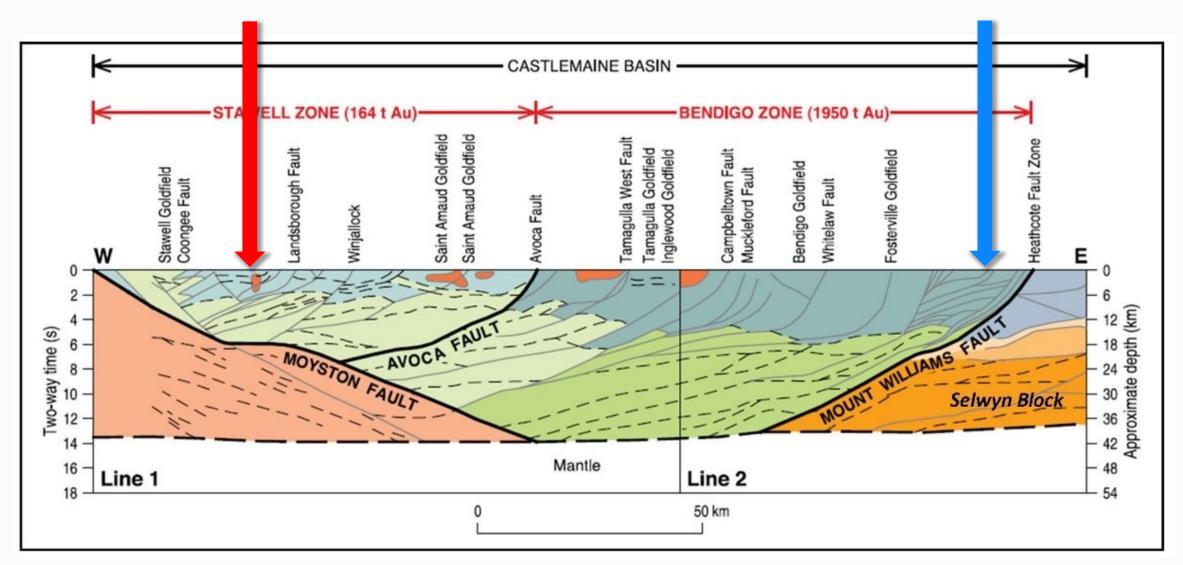


#### **Map Description**

- White solid dots represent drill targets
- White dots with black centre is first drilling phase locations
- RC drill program is being scheduled for December/ subject to rig availability/ conditions and landowner permission
- Map shows the Arsenic in soil contours over an upper continued gravity image with key positions identified. A selection of samples will be submitted for ultrafine analysis via Ultratrace laboratories to measure low level concentrations of elements including gold and antimony which will be incorporated into further drill targeting.

#### **Kingston Project**

#### **Toolleen Fosterville Project**

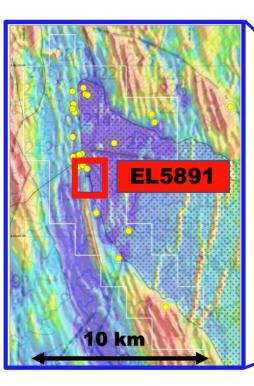


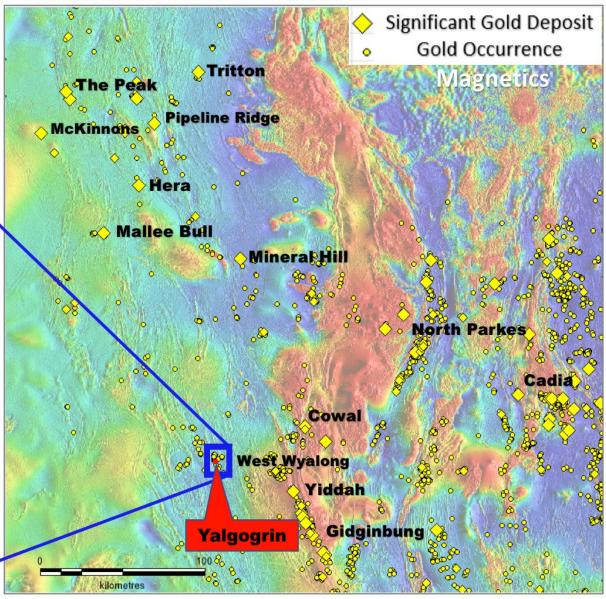
10



### Yalgogrin Project – Great Location, Close to Biggest Australian Producers

- Located in the World Class Gold District Lachlan Fold belt of NSW.
- Home to world class gold deposits including Cadia, North Parkes and Lake Cowal.
- The gold mineralisation is believed to be Orogenic style.
- EL5891 covers southern portion of Yalgogrin Goldfield.
- Gold mined historically within the granite and meta-sediments close to contact.



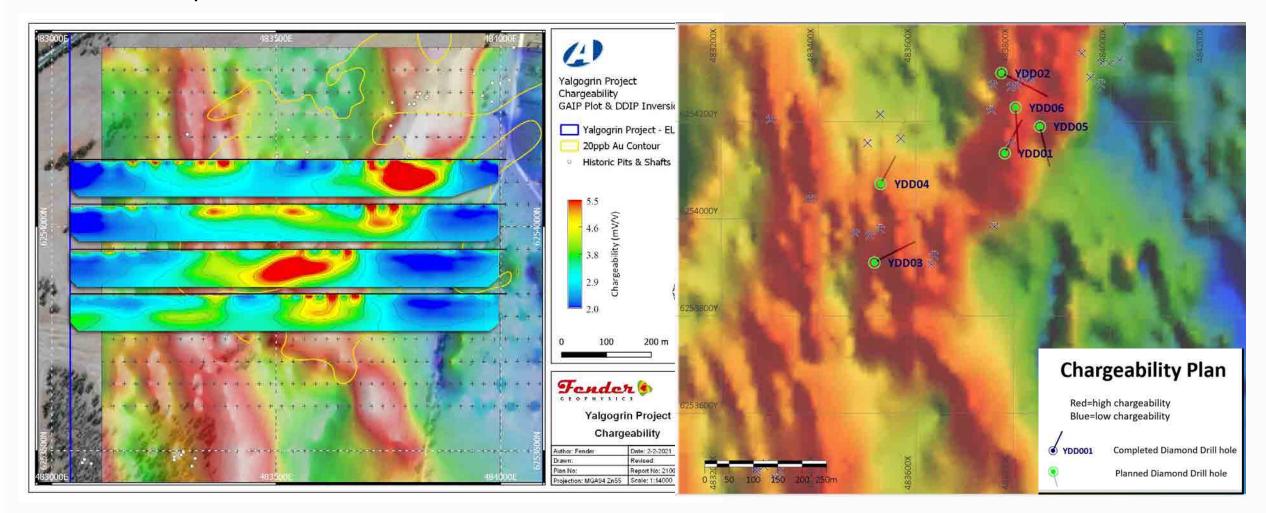




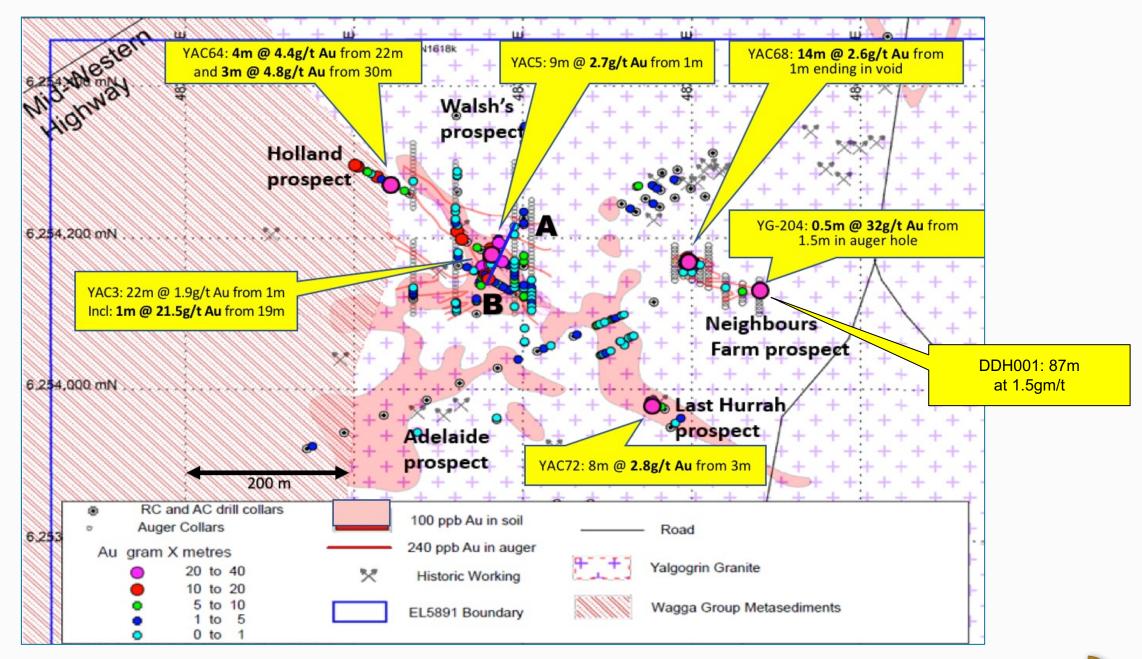
### **Yalgogrin Project – NSW Geophysics**

#### YDD01 intercepted 87m of gold at 1.5gm/t

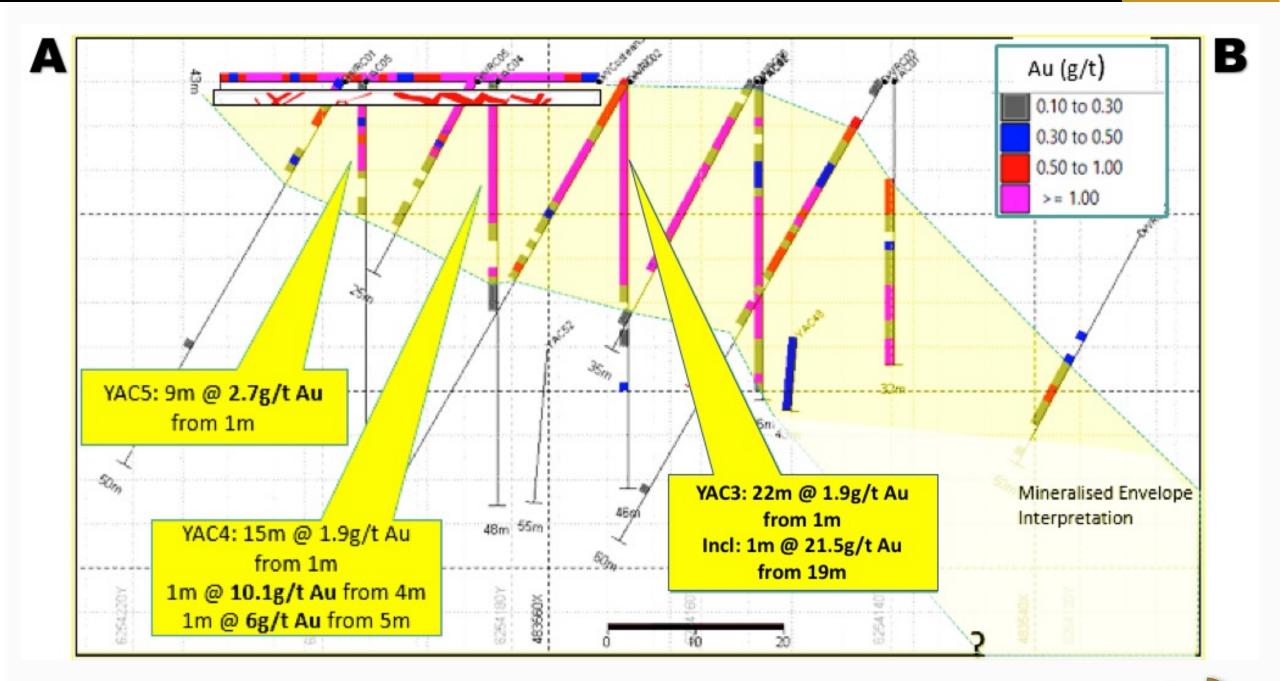
 The IP survey highlighted a significant number of highs in red with deep intersections down to 200m



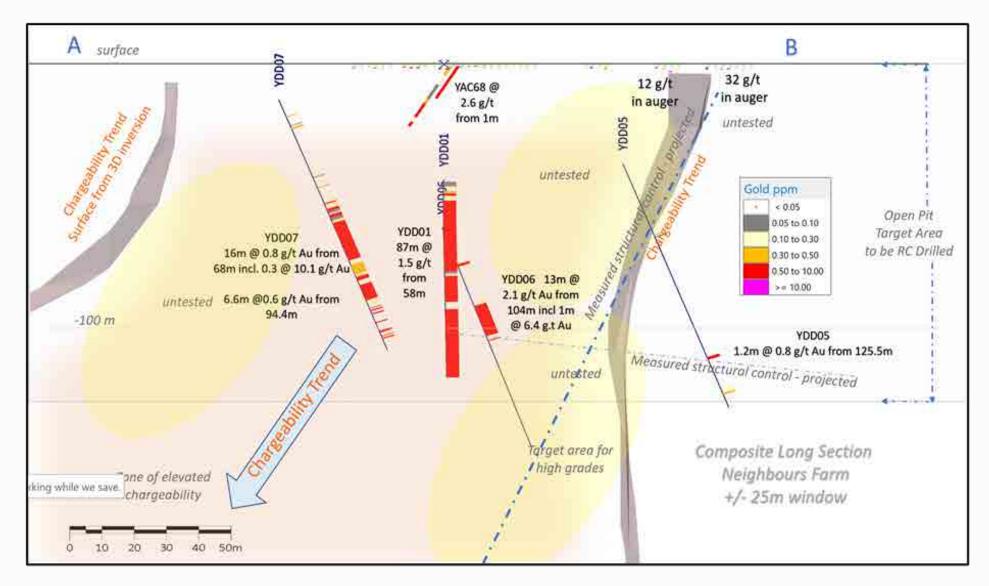
### Yalgogrin Project – EL5891 Best Intercepts on Plan



### Yalgogrin Project – Walsh's Prospect Section



### Yalgogrin Project – Next Drill Phase – Open Pit



YDD02 through to YDD07 were following up on **87m @ 1.5 g/t Au in YDD01.**YDD01 appeared to be drilled down dip of the mineralization, and this was confirmed in subsequent drilling.

#### The Best Assay Results

Were returned from the Neighbours Farm drill holes which included 1m @ 6.4 g/t Au in YDD06 and 0.3m @ 10 g/t Au in YDD07.

#### **Assay Results**

YDD06 and YDD07
were both within a
broader thickness of
mineralization grading
between 0.6 and 2.1 g/t
Au on average. True
width of the gold
mineralized envelope
>0.3 g/t Au is variable
up to 40m dipping
steeply to the northwest and displays pinch
and swell tendencies in
the three holes so far
intercepting gold.



### **Yalgogrin Project – Thin Section Showing Gold**




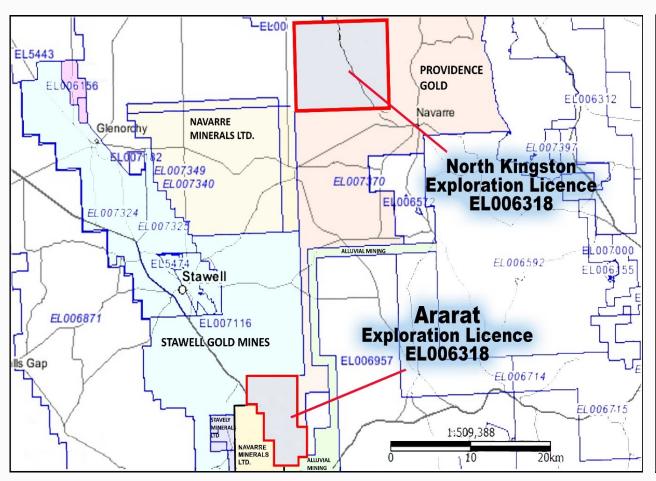
FIG 12: SAMPLE YDD1, 111,68-111.75m (Reflected plane polarised light, Obj. x50. Image PS124125). Within the sulfide-rich band at the margin of the vein, native gold grains (bright pale yellow, centre) lie in close association with pyrite (cream), arsenopyrite (white), sphalerite (dull medium grey\_ and galena (pale bluish grey).

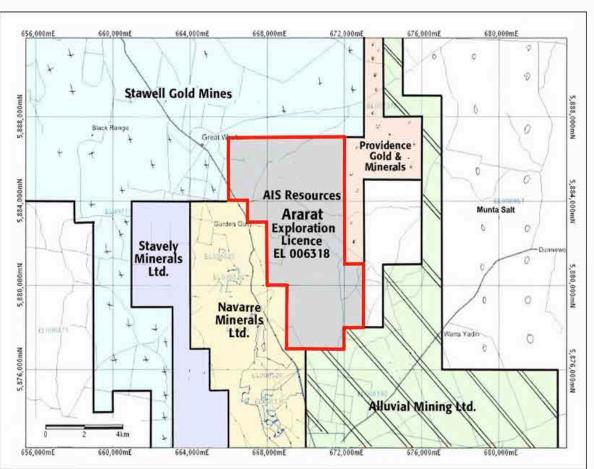


### **Kingston Gold Project – Exploration Licence EL6318**

#### The Exploration Licence EL6318 has two properties:

- The North Kingston Mine and the Ararat sections surrounded by multiple mining companies both public and private.
- Ararat western border is flanked by the Navarre Minerals (<u>ASX: NML</u>) and the Stavely Minerals (<u>ASX: SVY</u>) discoveries.

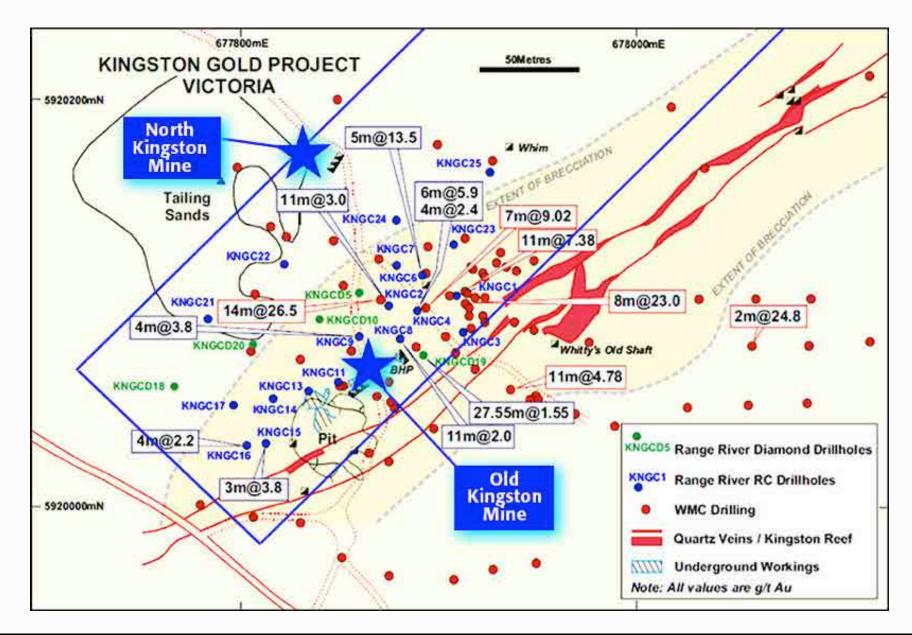






### **Kingston Gold Project – Kingston Mine Royalty 15%**

AIS has a 15% royalty for gold taken up to 150m around the Kingston Mine on the company's EL.





### **Kingston Gold Project – Overview**

### A Historically Prolific Gold Production Area

- 1900 to 1903 The Old Kingston Mine production as estimated by the then Mining Surveyor was 2,762ozs of gold from mining 11,764 tonnes of ore at 7.3 g/t Au average grade.
- 1931 to 1932 Previous exploration at North Kingston EL was undertaken by BHP/WMC under joint ventures with Southern Continental, Hume Mining and Platsearch. BHP commenced exploration at the North Kingston EL by sinking a shallow prospecting shaft 25 metres northeast of the Old Kingston Mine shaft.
- 1986 to 1989 Western Mining Corporation (WMC) recognised the potential for high-grade
- outcropping areas, making this magnetic trend a favourable corridor for hosting gold deposits. Previous drilling by Hume Mining and WMC has intersected 1m at 15.4 g/t and 2m at 24.8 g/t Au outside the Kingston Mine area.
- 1980s WMC Limited drilled 213 holes totalling 10,312m around the old Kingston Mine. This resulted in significant gold drill results – 8m @ 23.0 g/t Au from 28m in KINC6 – 9m @ 40.5 g/t Au from 78m in KINC58.





### **Kingston Gold Project – Overview – continued**

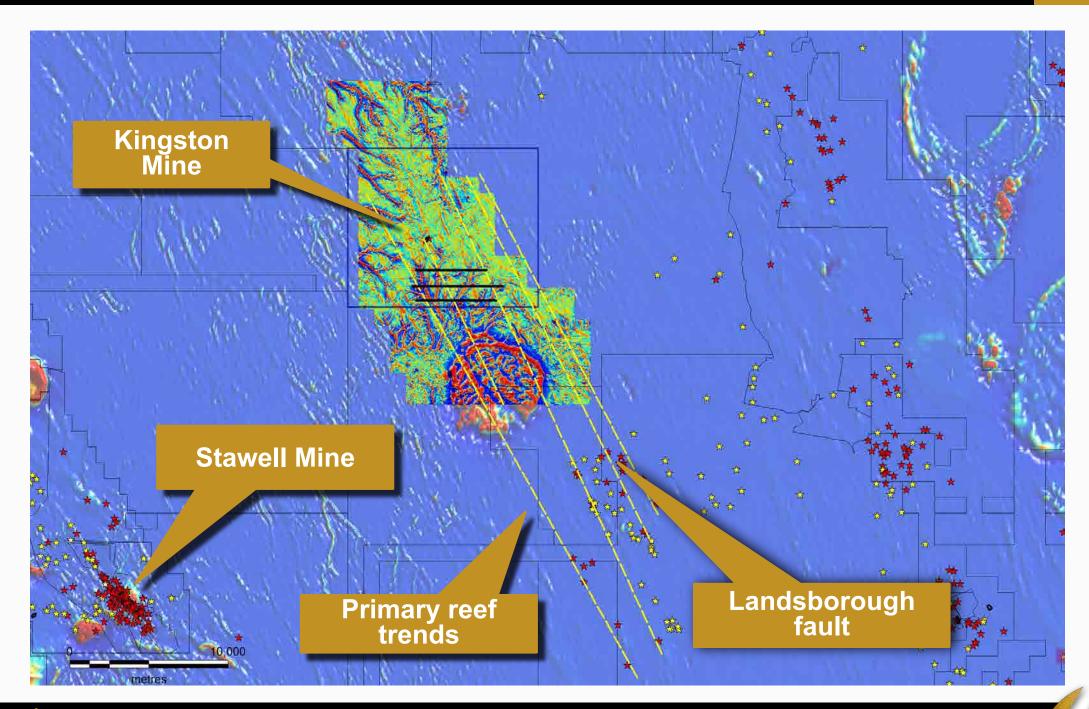
#### **Historically Prolific Gold from 2002 On**

- 2002-2010 Range River Gold Limited undertook a program of geological mapping, rock chip sampling and drilling. The best drilling results were 5m @ 12.6 g/t Au from 63m in hole KNGC6; 6m @ 5.8 g/t Au from 52m in hole KNGC4; and 5m @ 4.3 g/t Au from 77m in hole KNGC2.
- 2012 Navarre Minerals Limited which held the concession at the time announced drill results of 16.9m at 5.5 g/t Au from a depth of 65.7m down-hole, including 3.1m at 29.5 g/t Au. Visible gold was identified between 65.7m and 65.9m down-hole within a quartz breccia on the hanging wall side of a quartz lode structure.
- 2019 March Starwest Drilling drilled four holes for the current owners near the Old Kingston Mine site. Holes SWK001 to 4 to a depth of 70 to 80m with results up to 24.27 g/t Au.
- 2020 March Navarre The Resolution Lode drilling detected gold extending over 300m in depth which may continue further near the Coongee fault, in the Irvine Gold Prospect (on our Western border).





### **Kingston Gold Project – Magnetic Study Showing Trends and Drill Targets**






### **Bright Gold Project – Overview**

#### **Another Historically Prolific Gold Production Area**

- Bright Gold Project EL006194 contains more than 250 historical gold mines, reefs (quartz veins)
  and gold occurrences dating back to the 1890's.
- Historically the EL006194 yielded 341,000 oz gold at grades ranging between 7-99 g/t, averaging 22 g/t Au.
- The largest producers on the Project were the Rose, Thistle and Shamrock mine @ 22.2g/t Au for 140,000 oz and the Oriental Mine @ 28g/t for 6,194 oz.
- The Bright Gold Project a premium location and only 6 km from E79's Happy Valley Project.
- The Project and surrounds is comprised of many major historical workings and recorded production of over 730,000 oz from both alluvial and rock mining.
- In December 2021 AIS acquired 60% of the Bright Gold Project from Clarus Resources Pty Ltd with the option to acquire 100%.

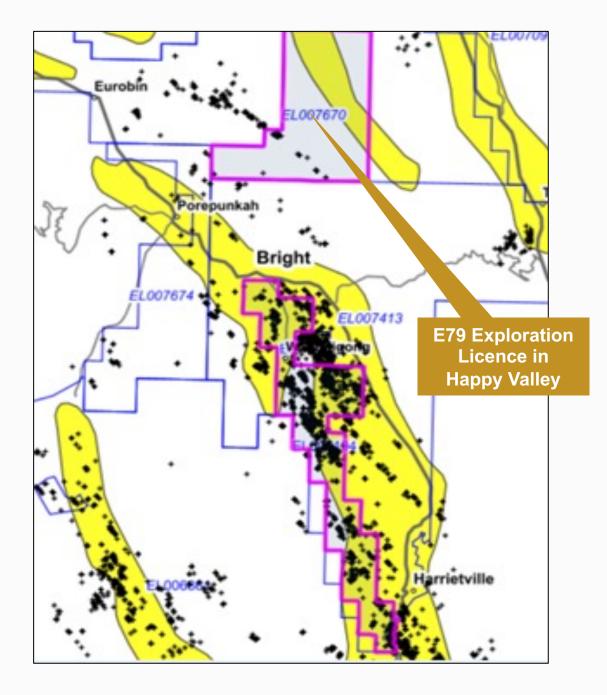
Williams Reef Mine rockchips of gold located only 600m metres from where drilling has commenced.

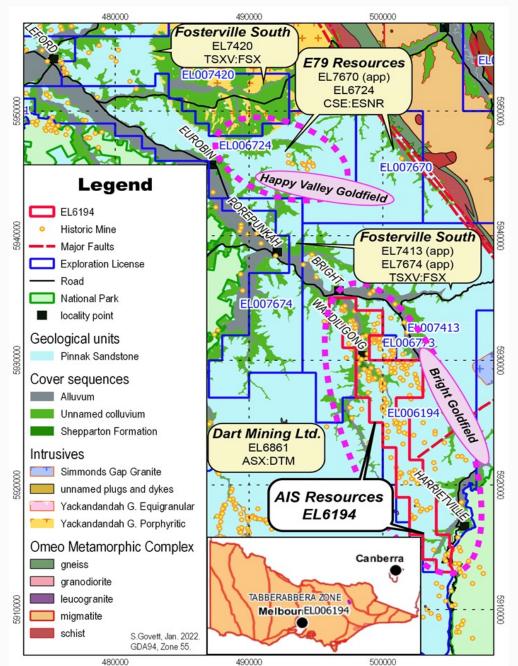






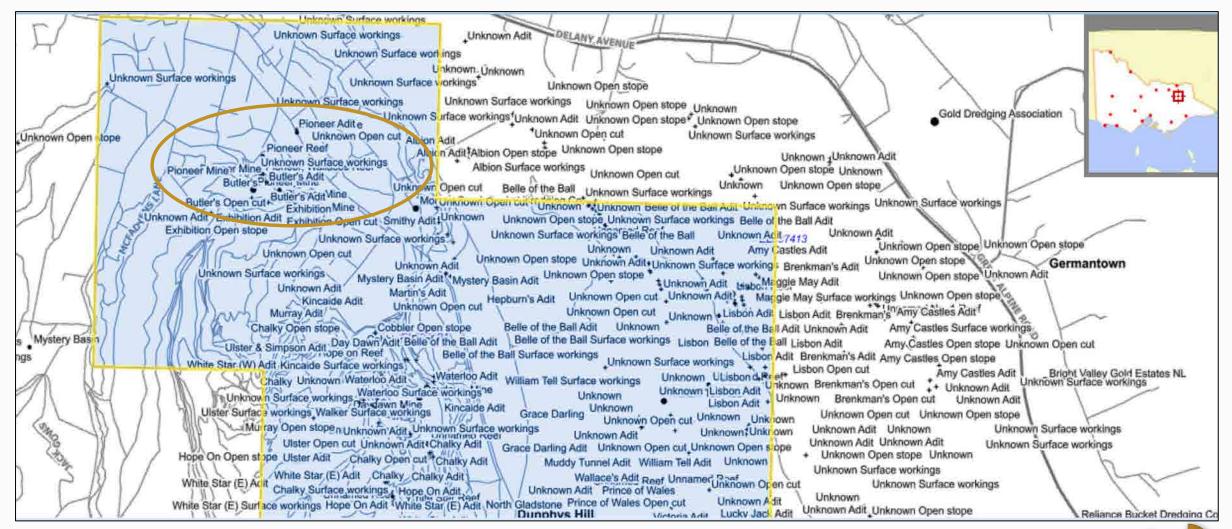
### **Bright Gold Project – Premium Location, Close Proximity to E79**



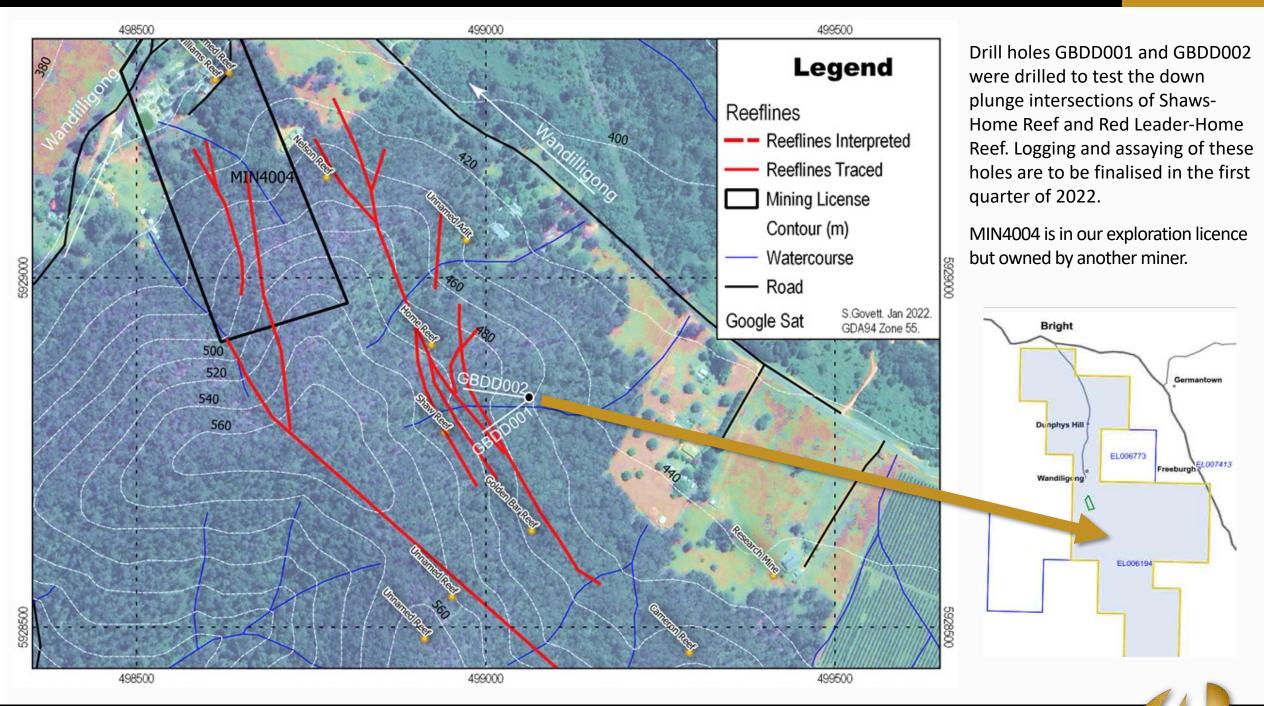


### **Bright Gold Project – 250 Historical Mines, Reefs & Workings**

Th northern section of the Exploration Licence shows the large number of historic mines, reefs and workings that are walk-up targets for drilling. The Pioneer Mine (shown in the gold ellipse) was the most successful mine in the northern area and will be drilled shortly by AIS Resources. Adjacent to the Pioneer mine is a cleared pine plantation area. The town of Bright is to the north.



### **Bright Gold Project – Golden Bar Reef Drill Holes – GBDD001-002**



### **Bright Gold Project – Core Sections Showing Sulphide Mineralization**





Stewart Govett and Chief Geologist Denis Walsh inspecting some of the 223 metres of DDH core from two drill holes showing massive sulphides that may contain gold and a large quartz vein intersected with pyrites and arseno-pyrites.

AIS Resources' Chief Geologist Denis Walsh and Stewart Govett have determined that 223 metres of DDH core from two drill holes produced in the most drilling show massive sulphides that may contain gold and a large quartz vein intersected with pyrites and arseno-pyrites.

Comparison of the structural relationships between five gold deposits in Ordovician rocks of the central Victorian slate belt reveals a similar history and structural control of gold mineralization.

Large quartz veins, spatially associated with gold mineralization, such as the famous saddle reefs of Bendigo, formed during the second deformation, earlier than the gold mineralization itself.

Access of fluids resulting from metamorphism and deformation to the brecciated, fractured and jostled blocks of country rock created conditions suitable for the precipitation of gold through a sequence of alteration, replacement and infill.

The dominant structural relationships that resulted in the generation of these sites were (A), the high angle of the axial plane of the fourth deformation to earlier structures and (B), the presence, during mineralization of large, pre-existing quartz veins that acted as structural discontinuities on which brecciation could occur. These factors allow a predictive capacity for exploration in the region.



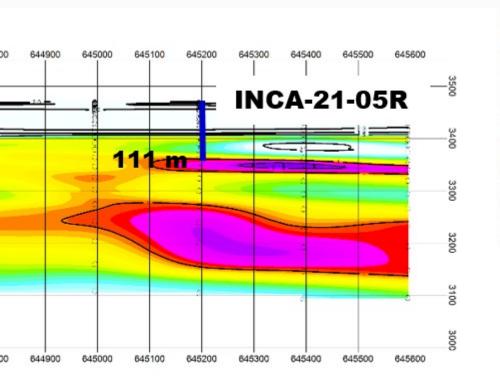


### Joint Venture with Spey Resources – 20% Equity interest

- USD\$6m buyout if indicated resource is >45,000 tonnes contained lithium
- Completed 3 x 50m holes,1 x 70m and starting 1 x 250m



Brines coming to surface



Receiver: Geonice TEM58 PROTEM 3.89 3.34 Transmitter: Geonics TEM37 3.02 Operator: A. Viani 2.73 2.47 PROCESSING HISTORY: 2.23 2.01 Processing Platform: IX1D v3.58 1.82 Inversion: 1D Automatic Smooth Layer 1.85 Imaging Platform: Geosoft Oasis 1.49 1.34 PLOTTING PARAMETERS: 1.22 1.10 Gridding Algorithm: Bi-Directional Gridding 0.99 Grid Cell Size: 2m 0.90 Colour Shading: Log 0.3 - 5 Ohm-m 0.81 0.73 Contour Interval: 1, 2, 5, 10, 20, 50, 100, 200 Ohm-n 0.88 0.60 0.54 Scale 1:5000 WOS SATUTED ON 195 AIS Resources Candela II Project

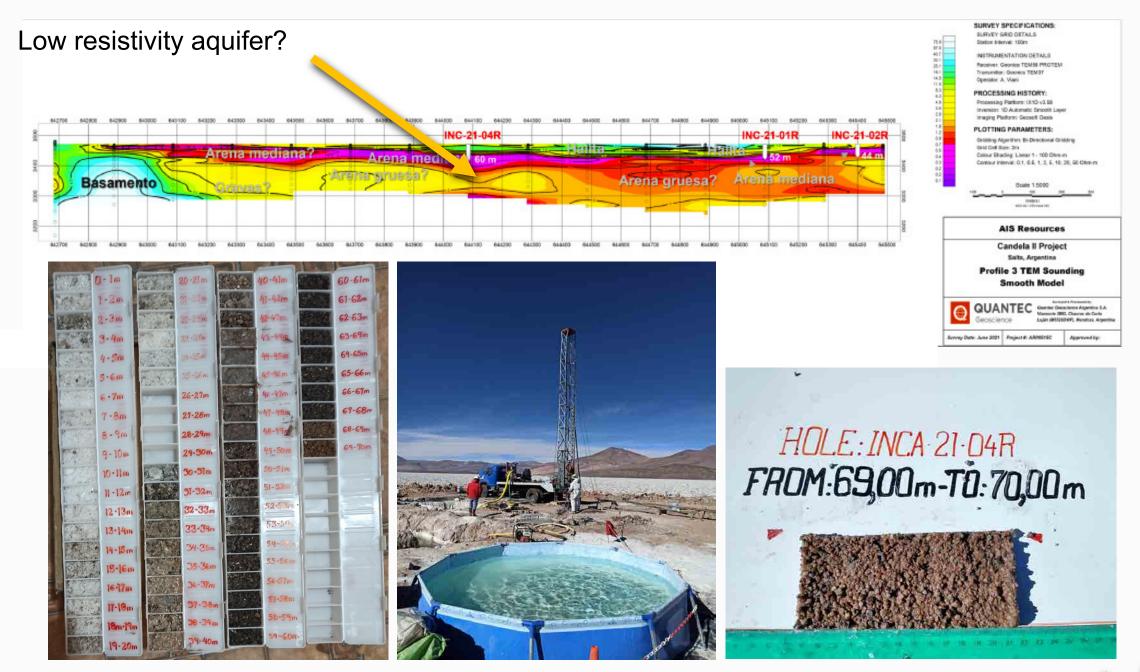
Salta, Argentina

Profile 1 TEM Sounding Smooth Resistivity

Progress so far in hole 5



### Incahuasi Project, Argentina – Geophysics & Aquifers




32

### Incahuasi Project, Argentina – Drilling at Drill Hole 1 Site

### Drill Rig located at drill hole 1 site



99.5% Lithium Carbonate produced from surface brine samples using Ekosolve<sup>©</sup> Process





## TSX-V: AIS OTCQB: AISSF

#### **Martyn Element – Chairman of the Board, Director**

- Founder and President of Element & Associates primarily focused on sourcing capital globally and advising companies worldwide with a proven track record of success. Has raised over \$500 million for the public and private companies he worked with.
- Cultivated extensive network and developed strong working relationships with brokerage firms, specialized funds and high net worth individuals around the world – for private and public equity financings.
- Was responsible for successfully advising 17 and listing 12 Australian public companies in Canada.
- Prior to forming Element and Associates in 1989, he gained experience in the public financial markets as a stock broker and subsequently as a director of corporate finance in Canada.

#### Phillip Thomas, BSc Geol, FAusIMM, MBusM, MAIG, MAIMVA, (CMV) - President & CEO

- Has spent the past 11 years exploring for gold in Canada, USA, Peru, Argentina and Australia. He is a member of the Victorian Gold Professionals Interest Committee and has worked on mesothermal and orogenic gold deposits.
- Chairman and CEO, Arrowstar Resources, 2012-2014 explored Tin Cup gold mine in Arizona, The Aztec gold Mine in Nasca Peru and Julian Gold Mine in California in addition to appraising a gold mine in Peru for AIS Resources.
- Most recently Phil has been involved in exploring and acquiring properties in Australia
- Experienced Geologist both in the field and has written bankable feasibility studies and proven and probable resource estimates, two NI43-101 reports, several JORC reports and property valuations and appraisals.
- Has significant investment banking experience holding senior executive/director roles with Macquarie Bank, ABN-Amro,
   McIntosh Securities and actuaries Watson Wyatt.
- Member of the Australian Institute of Geoscientists, Australasian Institute of Mineral Valuers and Appraisers, a board director, Certified Mineral Valuer. He has a BSc, Geology from the Australian National University, a MBM from Monash University and Certificate in Financial Planning. He has attended numerous advanced courses in geology technology, geophysics and resource evaluation and many Australian gold conferences. He has renewed his JORC qualifications in 2020.
- He attended the Adelaide University Post Graduate course in geophysics, and Turbidites found in Fosterville.

# TSX-V: AIS OTCQB: AISSF

#### Kiki Smith – CFO, CPA CGA, Director

- Over 20 years experience assisting private and public companies in the roles of accountant, corporate controller and chief financial officer in mining, oil and gas, real estate, high technology, food production, and investment fund management.
- Member of the Chartered Professional Accountants of British Columbia with Bachelor degree in economics.

#### **Anthony Balme – FCA Independent Director**

- An active participant in a number of public and private ventures with a focus on early stage opportunities in the resource sector.
- He is the Chairman of Carter Capital Ltd., Lymington Underwriting (insurance) and Alton Resource Corporation.
- In the public sector, he is Chairman of Forum Energy Metals listed on the TSX and formerly of Ortac Resources (AIM).

### **Management Team**

#### Denis M. Walsh, Chief Geologist, BSc, MAIG

- He is integral to the success and future development of AIS' Fosterville-Toolleen, Yalgogrin and Kingston properties.
- Has deep experience exploring the Lachlan Fold Belt Victoria and NSW for gold, silver, copper, platinum, nickel/cobalt/scandium.
- Previously Denis was the Senior Contract Exploration Geologist with Kirkland Lake Gold.

#### Dr. Rod Boucher, BSc Geol, PhD Geol, Advisory Board Member

- Toolleen vendor and world-class Victorian goldfields geologist living in Bendigo.
- Since 1997 working on turbidite-hosted gold deposits at Fosterville, Bendigo, Ballarat and numerous smaller deposits.
- Specialist in grass-roots exploration, including mapping, geophysics, geochemistry, drilling.

#### **Stewart Govett, Geological Advisor / Consultant**

- Specialist in gold mining and exploration in central Victoria, both undercover and Paleozoic basement.
- Kingston area experience, worked on Lockington. Commodity exposure and experience include orogenic (disseminated and mesothermal), epithermal gold/silver, VMS, and mineral sands.



A.I.S. Resources Limited – Capital Structure – February 15, 2022

		SHARES	POSSIBLE PROCEEDS
ISSUED AND OUTSTANDING		177,975,409	
EXPIRY DATE	PRICE	WARRANTS	\$ CAD
20-Jun-26	0.15	6,060,000	909,000
14-Jan-26	0.15	4,000,000	600,000
9-Jul-23	0.12	11,071,500	1,328,580
29-Jan-23	0.12	16,408,000	1,968,960
26-Feb-22	0.12	12,622,222	1,514,667
01-Dec-22	0.10	18,970,000	1,897,000
18-Aug-22	0.08	27,833,333	2,226,667
23-Dec-22	0.05	5,000,000	250,000
		101,965,055	\$ 10,694,873
EXPIRY DATE	PRICE	OPTIONS	\$ CAD
12-Nov-26	0.05	1,100,000	55,000
9-Jul-26	0.08	2,500,000	200,000
11-Jan-26	0.08	616,667	49,333
7-Jan-26	0.08	2,250,000	180,000
2-Nov-25	0.065	200,000	13,000
2-Oct-25	0.075	1,150,000	86,250
25-Aug-25	0.07	2,115,000	148,050
23-Sep-24	0.12	500,000	60,000
23-Jul-24	0.10	3,130,000	313,000
17-Aug-23	0.20	950,000	190,000
24-Nov-22	0.20	1,040,000	208,000
24-Nov-22	0.91	670,000	609,700
25-Aug-22	0.20	175,000	35,000
14-Feb-22	0.20	110,000	22,000
14-Feb-22	0.68	150,000	102,000
		16,656,667	\$ 2,271,333
FULLY DILUTED		296,597,131	\$ 12,966,207

### **Corporate Contact**

A.I.S. Resources Limited

Suite 3501 1055 Dunsmuir Street PO Box 49114 Vancouver BC V7X 1H7

T +1-604-687-6820

Listed on:

Canada

TSX.V: AIS | OTCQB: AISSF

www.aisresources.com

For more information, please contact:

Martyn Element
Chairman of the Board, Director
M +1-604-220-6266
melement@aisresources.com

Phillip Thomas
Chief Executive Officer, President,
Geologist, Certified Mineral Valuer
M +1-323 5155 164 (Canada/USA)
M +61 433 747 380 (International Cell)
pthomas@aisresources.com

